South Australia

Liquor Licensing (Dry Areas—Long Term) Variation Regulations 2004

under the Liquor Licensing Act 1997

Contents

Part 1—Preliminary

- 1 Short title
- 2 Commencement
- 3 Variation provisions

Part 2—Variation of Liquor Licensing (Dry Areas—Long Term) Regulations 1997

- 4 Variation of Schedule 1—Long term dry areas
- 5 Variation of Schedule 2—Plans of long term dry areas

Schedule 1—Plans to be substituted

Part 1—Preliminary

1—Short title

These regulations may be cited as the *Liquor Licensing (Dry Areas—Long Term)* Variation Regulations 2004.

2—Commencement

These regulations come into operation on the day on which they are made.

3—Variation provisions

In these regulations, a provision under a heading referring to the variation of specified regulations varies the regulations so specified.

Part 2—Variation of Liquor Licensing (Dry Areas—Long Term) Regulations 1997

4—Variation of Schedule 1—Long term dry areas

(1) Schedule 1, items headed "Gawler—Area 1", "Gawler—Area 2" and "Gawler—Area 3"—delete these items and substitute:

Gawler—Area 1

(see Schedule 2: Gawler—Plan No 1)

The area in Gawler bounded as follows:

Commencing at the point at which the western boundary of Julian Terrace intersects the northern boundary of Bridge Street South, then south-westerly along that boundary of Bridge Street South to the western bank of the South Para River, then generally northerly, northeasterly, north-westerly, south-westerly and northerly along that same bank of the River to the point at which it crosses Fourteenth Street, then south-easterly, easterly and north-easterly along the southern boundary of Fourteenth Street to the point at which it meets the southwestern boundary of Lot 675 FP211461, then generally south-easterly, easterly and northeasterly along the south-western, southern and eastern boundaries of that Lot to the southern boundary of Scheibener Terrace, then generally easterly and north-easterly along that boundary of Scheibener Terrace to the southern boundary of Tod Street, then easterly along that boundary of Tod Street to the point at which it meets the south-western boundary of Whitelaw Terrace, then generally southeasterly and southerly along that boundary of Whitelaw Terrace and Julian Terrace to the point of commencement.

Gawler—Area 2

(see Schedule 2: Gawler—Plan No 1)

The area in Gawler bounded on the south by the northern boundary of Walker Place and the north-eastern boundary of Whitelaw Terrace, on the west by the eastern boundary of Reid Street, on the north by the southern boundary of Finniss Street, and on the east by the western boundary of Murray Street.

Gawler—Area 3

(see Schedule 2: Gawler—Plan No 2)

The area hatched in Gawler—Plan No 2 in Schedule 2.

7 p.m. on each day to 7 a.m. on the following day, until 7 a.m. on 30 April 2007. The consumption and possession of liquor are prohibited.

7 p.m. on each day to 7 a.m. on the following day, until 7 a.m. on 30 April 2007. The consumption and possession of liquor are prohibited.

7 p.m. on each day to 7 a.m. on the following day, until The consumption and possession of liquor are

7 a.m. on 30 April prohibited. 2007.

(2) Schedule 1, item headed "Gawler—Area 4", column headed "Period"—delete "30 April 2004" and substitute:

30 April 2007

(3) Schedule 1—after item headed "Gawler—Area 4" insert:

Gawler—Area 5

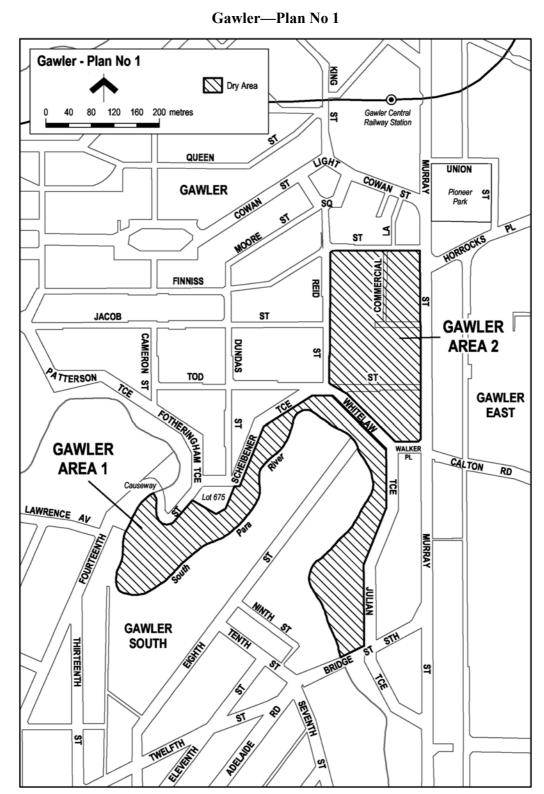
(see Schedule 2: Gawler—Plan No 3)

The area hatched in Gawler—Plan No 3 in Schedule 2.

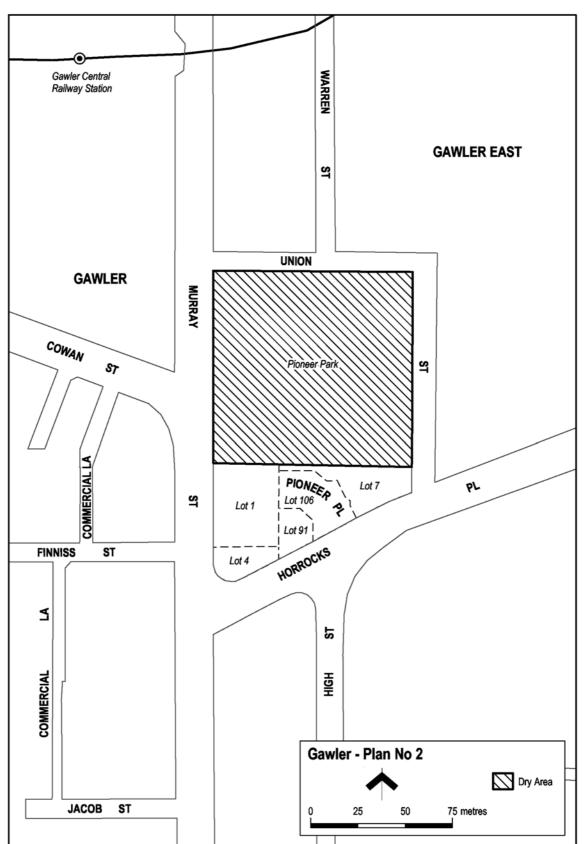
8 p.m. on each day
to 7 a.m. on the
following day, untilThe consumption
and possession of
liquor are
prohibited.7 a.m. on 30 April
2007.prohibited.

5—Variation of Schedule 2—Plans of long term dry areas

Schedule 2, plans headed "Gawler—Plan No 1", "Gawler—Plan No 2" and "Gawler— Plan No 3"—delete the plans and substitute the plans headed "Gawler—Plan No 1", "Gawler—Plan No 2" and "Gawler—Plan No 3" in Schedule 1 of these regulations.

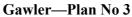


Schedule 1—Plans to be substituted



Gawler—Plan No 2

LITTLE PAYTON $^{\prime}$ Gawler - Plan No 3 PATION Dry Area 0 50 100 150 metres s There WILLASTON North KELLYS Para Gawler Oval River Railway Station ۲ THOMAS TCE 習 Netball Courts ଝ NIXON SUTTON ST PARNELL ST COWAN ST GAWLER Princes Park Oval SCHOOL RD Gawler Primary School FINNISS ST TCE Gawler JACOB ST Recreation Centre River PATTERSON Gawler Oval and Gawler TCE Dog Track South Para GAWLER SOUTH Pinet



Note—

As required by section 10AA(2) of the *Subordinate Legislation Act 1978*, the Minister has certified that, in the Minister's opinion, it is necessary or appropriate that these regulations come into operation as set out in these regulations.

Made by the Governor

with the advice and consent of the Executive Council on 29 April 2004

No 26 of 2004

OLGC 2/2004