South Australia

Liquor Licensing (Dry Areas—Short Term) Variation Regulations 2010

under the Liquor Licensing Act 1997

Contents

Part 1—Preliminary

- Short title
- 2 Commencement
- Variation provisions

Part 2—Variation of *Liquor Licensing (Dry Areas—Short Term)* Regulations 1997

- Variation of Schedule 1—Short term dry areas Variation of Schedule 2—Plans of short term dry areas

Schedule 1—Plans to be substituted

Part 1—Preliminary

1—Short title

These regulations may be cited as the *Liquor Licensing (Dry Areas—Short Term)* Variation Regulations 2010.

2—Commencement

These regulations come into operation on the day on which they are made.

3—Variation provisions

In these regulations, a provision under a heading referring to the variation of specified regulations varies the regulations so specified.

Part 2—Variation of Liquor Licensing (Dry Areas—Short Term) Regulations 1997

4—Variation of Schedule 1—Short term dry areas

Schedule 1, item headed "Wallaroo—Area 1", column headed "Area", description of area—delete "then south-easterly and north-easterly along that boundary of Lot 1003 to the western boundary of Lot 915 of DP 36451, then north-easterly and south-easterly along the western and northern boundaries of Lot 915 to the western boundary of Lot 50 of DP 39503, then northerly and easterly along the western and northern boundaries of Lot 50" and substitute:

> then southerly along the low water mark to the northern side of the northern breakwater of the Copper Cove Marina, then westerly, southerly and easterly along the low water mark around the northern, western and southern sides of that northern breakwater and the northern side of the marina to the eastern boundary of Lot 1003 of DP 56470, then northerly along the eastern boundary of Lot 1003 and the eastern boundary of Piece 915 of DP 36451 to the southern boundary of Lot 50 of DP 39503, then westerly, northerly and easterly along the southern, western and northern boundaries of Lot 50

Schedule 1, item headed "Wallaroo—Area 1", column headed "Period"—delete (2) "12 noon on 31 December 2009 to 7 am on 1 January 2010." and substitute:

12 noon on 31 December 2010 to 7 am on 1 January 2011.

12 noon on

Schedule 1, item headed "Wallaroo—Area 2"—delete the item and substitute:

Wallaroo—Area 2

(see Schedule 2: Wallaroo—Plan 2)

The area in Wallaroo bounded as follows: 31 December 2010 to commencing at the point at 7 am on 1 January 2011. of liquor is prohibited. which the northern boundary of Jetty Road meets the eastern boundary of Heritage Drive, then north-easterly along that eastern boundary of Heritage Drive to the point at which it meets the western boundary of Lot 2001 of DP 82762, then generally southerly and south-easterly along that western boundary of Lot 2001 and the western boundary of Lot 2002 of DP 82762 to the point at which that boundary of Lot 2002 meets the north-western boundary of Lot 2005 of DP 82762, then in a straight line by the

The consumption of liquor is prohibited and the possession

shortest route to the north-western boundary of Lot 313 of TP 211103, then south-westerly along that boundary of Lot 313 to the northern boundary of Jetty Road, then north-westerly along that boundary of Jetty Road to the point of commencement.

Wallaroo—Area 3

(see Schedule 2: Wallaroo—Plan 2)

12 noon on

31 December 2010 to

7 am on 1 January 2011.

The area in Wallaroo bounded as follows: commencing at the point at which the north-eastern boundary of Owen Terrace meets the south-eastern boundary of Emu Street, then in a straight line by the shortest route (across Emu Street) to the point at which the north-western boundary of Emu Street meets the north-eastern boundary of Jetty Road, then generally north-westerly and westerly along that boundary of Jetty Road to the point at which it meets the south-western boundary of Lot 104 of DP 57809, then south-easterly along the prolongation in a straight line of that boundary of Lot 104 to the point at which the prolongation intersects the southern boundary of Jetty Road, then generally easterly and south-easterly along that boundary of Jetty Road to the point at which it meets the north-western boundary of Emu Street, then in a straight line by the shortest route (across Emu Street) to the south-eastern boundary of Emu Street, then north-easterly along that boundary of Emu Street to the point of commencement.

The consumption of liquor is prohibited and the possession of liquor is prohibited.

Wallaroo—Area 4

(see Schedule 2: Wallaroo—Plan 3)

The area in and adjacent to Wallaroo bounded as follows: commencing at the 7 am on 1 January 2011. of liquor is prohibited. point at which the northern boundary of Jetty Road meets the south-western boundary of Lot 104 of DP 57809, then north-westerly along that boundary of Lot 104 and the prolongation in a straight line of that boundary to the low water mark on the eastern side of Spencer Gulf (Wallaroo Bay), then generally easterly and north-easterly along the low water mark to the southern side of the southern breakwater of the Copper Cove Marina, then along the low water mark on the southern, western and northern sides of that southern breakwater and the southern side of the marina to the point at which it is intersected by the prolongation in a straight line of the south-eastern boundary of Lot 1000 of DP 56470 (from the easternmost point on that south-eastern boundary), then south-westerly along that prolongation and boundary of Lot 1000 to the point at which it meets the north-western boundary of Heritage Drive, then generally south-westerly along that boundary of Heritage Drive to the point at which it meets the western boundary of Lot 50 of FP 29064, then generally northerly along that boundary of Lot 50 to the southern boundary of the road reserve that constitutes the Office Beach Caravan Park access road, then generally south-westerly and southerly along that boundary of the road reserve to the point at which

12 noon on 31 December 2010 to

The consumption of liquor is prohibited and the possession

4

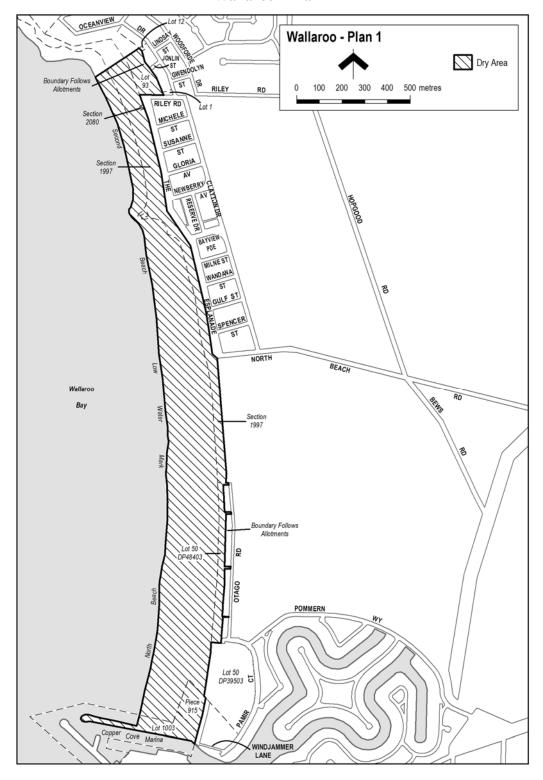
it meets the eastern boundary of Lot 13 of DP 44166, then generally north-westerly and northerly along the boundary of Lot 13 to the point at which the northern boundary of Lot 13 meets the southern boundary of Lot 322 of TP 211103, then generally westerly along that boundary of Lot 322 to the point at which it meets the eastern boundary of Lot 104 of DP 57809, then south-easterly along that boundary of Lot 104 to the northern boundary of Jetty Road, then westerly along that boundary of Jetty Road to the point of commencement.

5—Variation of Schedule 2—Plans of short term dry areas

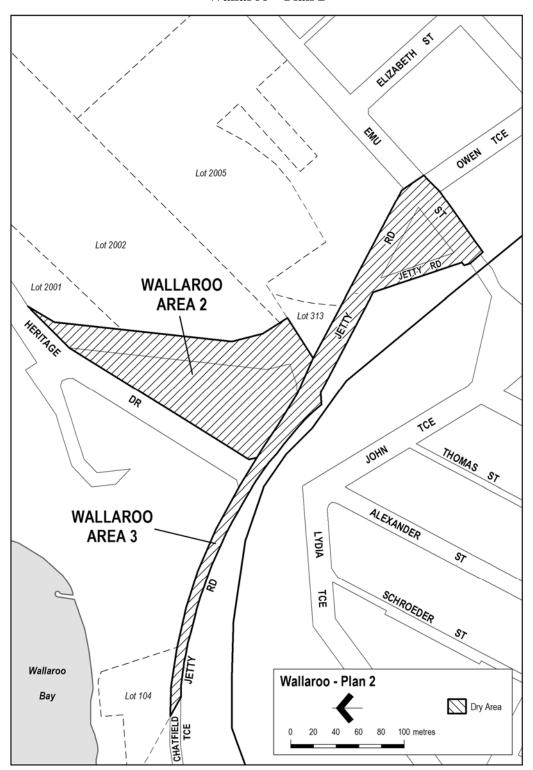
Schedule 2, plans headed "Wallaroo—Plan 1" and "Wallaroo—Plan 2"—delete the plans and substitute the plans headed "Wallaroo—Plan 1", "Wallaroo—Plan 2" and "Wallaroo—Plan 3" in Schedule 1 of these regulations

Schedule 1—Plans to be substituted

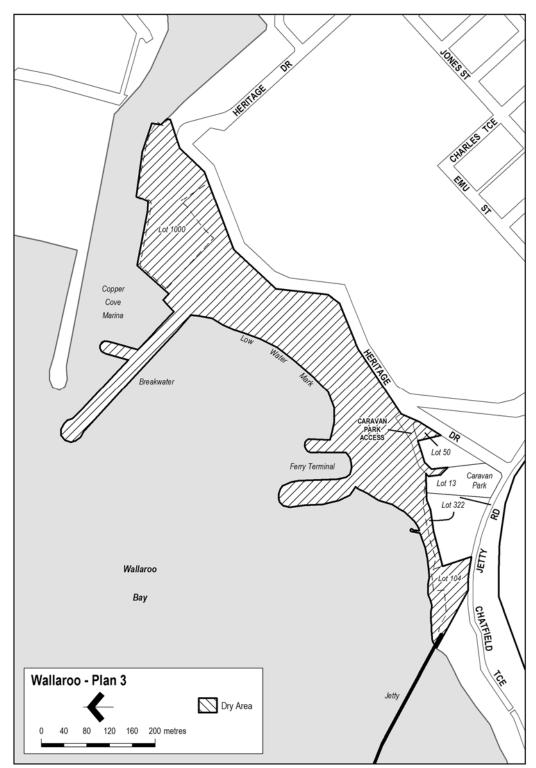
Wallaroo—Plan 1



Wallaroo—Plan 2







Note-

As required by section 10AA(2) of the *Subordinate Legislation Act 1978*, the Minister has certified that, in the Minister's opinion, it is necessary or appropriate that these regulations come into operation as set out in these regulations.

Made by the Governor

with the advice and consent of the Executive Council on 9 December 2010 No 255 of 2010 10MCA0049CS